

NE I-35 And Loop 410 Area Planning Team

Meeting #2

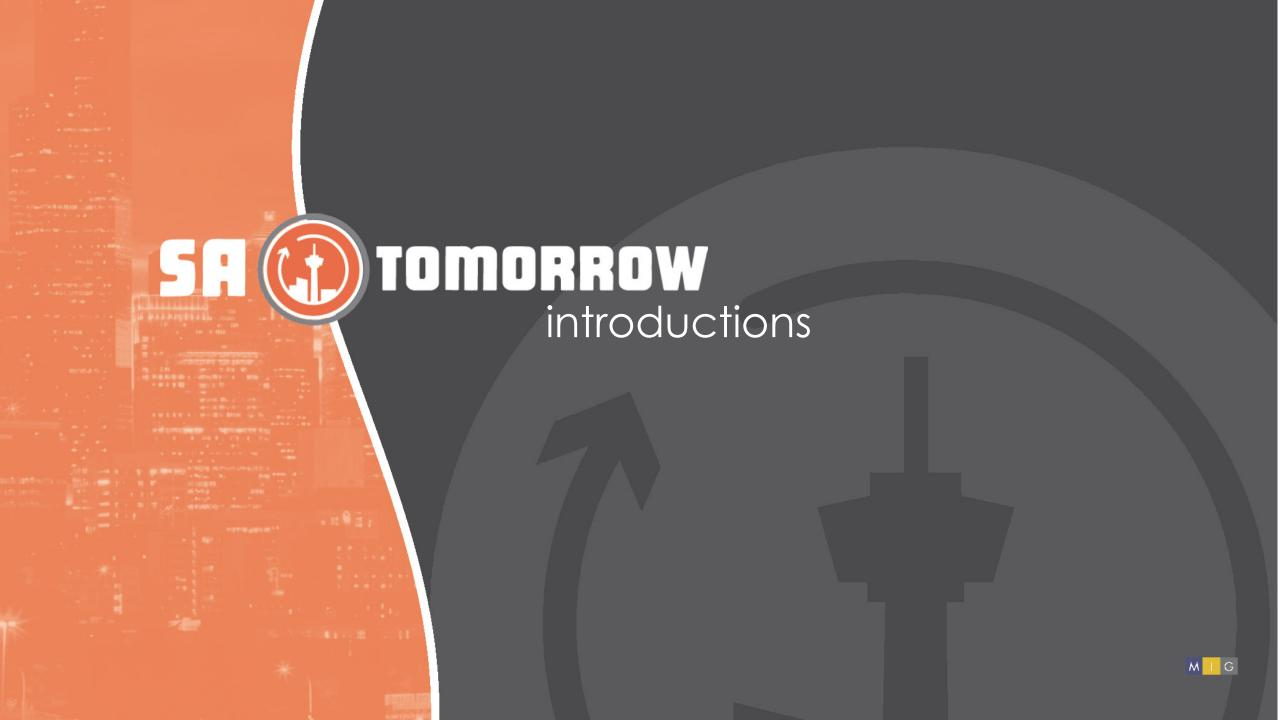
Existing Conditions/Visioning and Goals Thursday, March 21, 2019



Wayland Baptist University Campus Warketing Services

7:45 AM – 9:45 AM ambridge Systematics, Inc.

Economic & Planning Systems, In Mosaic Planning and Development Service Ximenes & Associate



NE I-35 and Loop 410 Project Team


- Heather Yost, Project Manger
 City of San Antonio, Planning Department
- Krystin Ramirez, Senior Project Associate
 MIG, Inc.
- Mukul Malhotra, Principal MIG, Inc.

Meeting Objectives

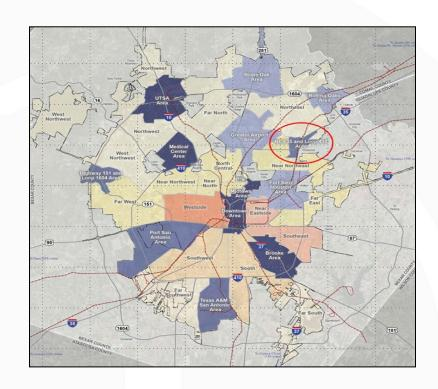
- Review existing conditions findings and maps
- Review survey results
- Discussion of assets, opportunities, and challenges
- Identify a vision for NE I-35 and Loop 410
 Area



NE I-35 and Loop 410 Regional Center Plan



The Comprehensive Plan is City's overarching, long-range policy document that guides decision-making on future growth, development, land use, infrastructure, public services, etc.



Regional Center Plans cover many of the same topics as the Comp Plan, but at a much greater level of detail in regards to land use, public and park space, mobility, economic development, housing, etc.

Regional Center Planning Project Phases

1

Analysis & Visioning

Existing conditions; existing plans review; vision and goals; focus areas and corridors; Community Meeting #1

Early 2019

2

Plan Framework

Develop plan elements; focus areas and key corridors; transformative projects; Community Meeting #2

Mid 2019-Early 2020

3

Recommendations & Implementation

Action and phasing strategies; draft Plan elements; Community Meeting #3

Late 2019-Early 2020

4

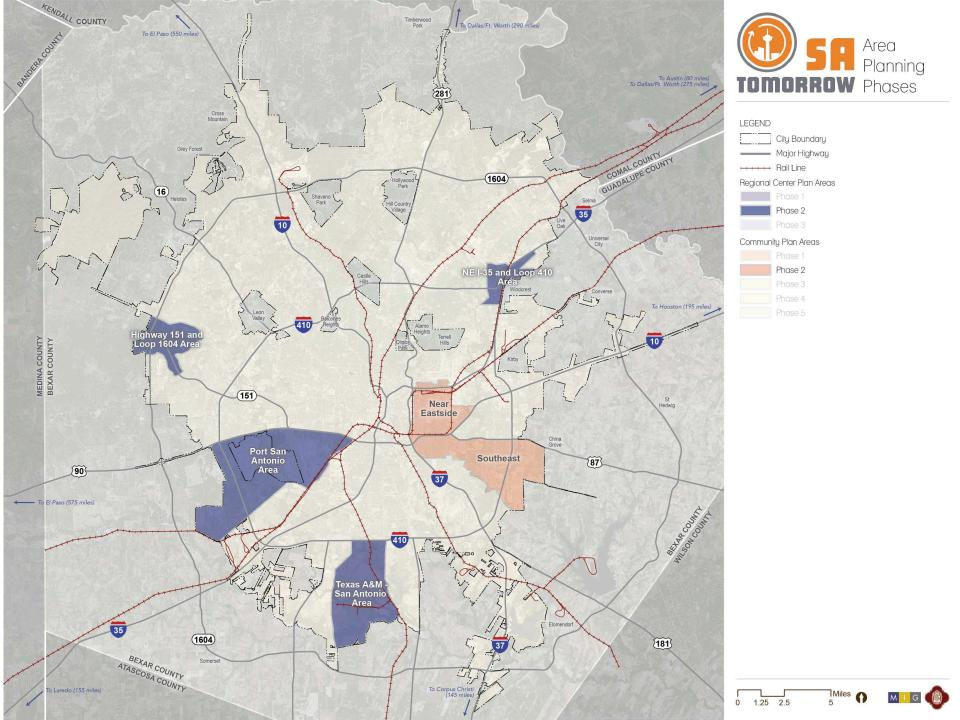
Documentation & Adoption

Public Hearings, adoption, final summary and ePlan

Early-Mid 2020



Phase Two Plan Areas





REGIONAL CENTER W W McAllister 35 Salade Creek Greenway North MacArthur 410 Robert L B Tobin Salade Creek Greenway North 368

Center

Regional

Loop 410 Area

and

2 ~



STUDY AREA

Regional Center Area Boundary

Adjacent Regional Center or Community Area

Public or Private Park or Open Space

----- River or Stream

----- Railroad Line

50










Northeast I-35 and Loop 410 REGIONAL CENTER EXISTING LAND USE Regional Center Area Boundary Adjacent Regional Center or Community Area Institutional and/or Talal Tax Exempt Industrial Commercial Agriculture Residential Open Space / Park Private Open Space Wurzbach Pkwy Vacant Other / Not Specified Crestway Dr. 50 Lanark Dr

Existing Land Use

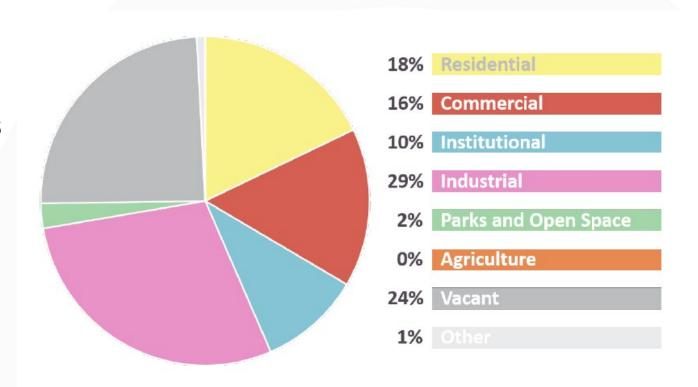
Existing Land Uses





Existing Land Uses

- Varied mixture of uses:
 - Nearly a third is industrial
 - Many large industrial users
 - Mostly single-family residential uses
 - Small amount of multifamily
 - Limited Commercial and Institutional uses
 - Vacant land for growth



Northeast I-35 and Loop 410 REGIONAL CENTER MOBILITY MAP W W McAllister Regional Center Area Boundary Adjacent Regional Center or Community Area minimum minimum Block ----- Rail Line Park or Öpen Space Stream 35 VIA Bus Route VIA Bus Stop Proposed LRCTP Route Salado Creek Greenway North Proposed LRCTP Stap Existing Bicycle Trail, Lane or Route Wurzbach Pkyy Proposed Bicycle Trail, Lane or Route* * Acquired from the 2011 Bicycle Master Plan Contraction of the last ***** Crestway Dr. MacArthur 410 Salado Creek Greenway North acon Rd ******* Robert L B Tobin 50 Salado Creek Greenway North (368) 0 0.125 0.25

29

MG

ansportation and Mobility

Transportation and Mobility

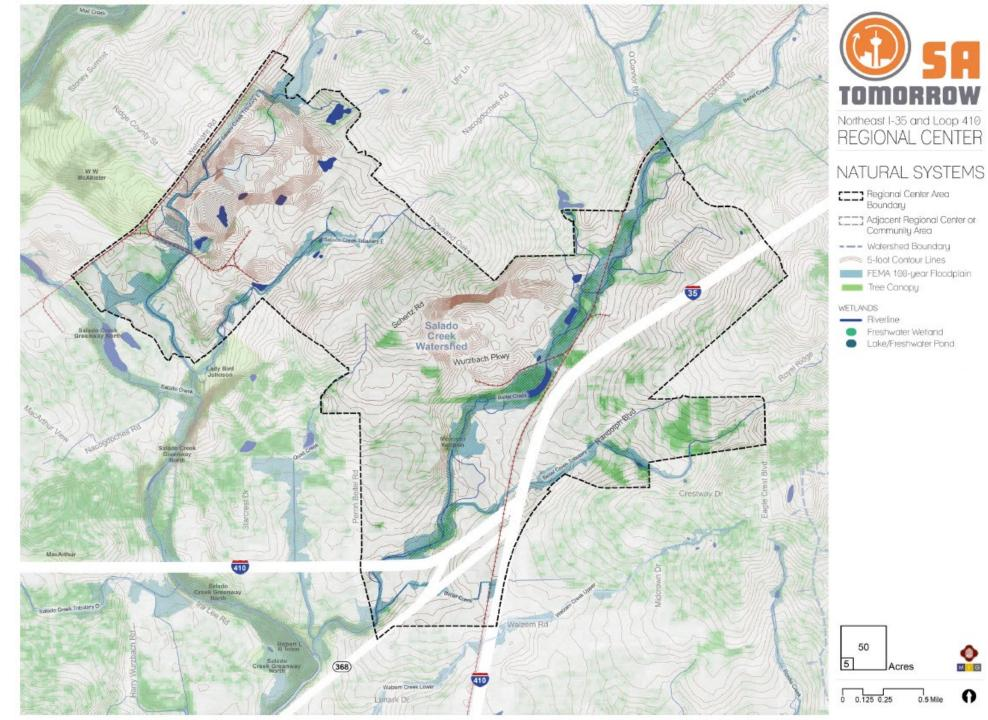
- Auto-oriented corridors
- Primary corridors
 - Loop 410
 - Interstate 35
 - Wurzbach Parkway
 - Thousand Oaks
 - Nacogdoches Road
 - Randolph Road
 - Wetmore Road
 - Austin Highway
 - Perrin Beitel Road
 - Walzem Road







Natural Systems



Natural Systems

- Salado Creek
 Watershed
 - Salado CreekTributary E
- Beitel Creek
 - Beitel Creek Tributary







Northeast I-35 and Loop 410 REGIONAL CENTER **AMENITIES AND** ACCESS Regional Center Area Boundary Adjacent Regional Center or Community Area Block Park or Open Space ----- Stream ----- Greenway Public School Salado Creek Greenway North Private School Charter School Wurzbach Pkwy Magnet School Place of Worship Library Museum Community Center Amusement Park Community Garden Trailhead Movie Theater or Planetarium Sladium or Arena Physical Barriers Major Road Rall Line hoomplele Sidewalks Crestway Dr. MacArthur Robert L B Tobin 50 Salado Greek Greenway North 0 0.125 0.25 Lanark Dr

and Access

Amenities

Amenities and Access

- Toyota Field
- Morgan's Wonderland
- Clear Spring Elementary
- Thousand Oaks Library
- Morrison Kallison
 Park





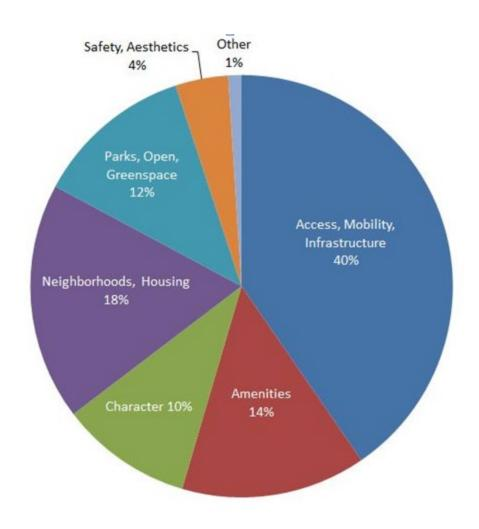
Community Engagement

- Visioning Questionnaire
 - January to March 2019
 - 42 respondents
- All Residents Meeting
 - February 21, 2019
 - About 50 attendees

A.	
В.	
C.	
2. What is m	issing from this area? Please limit answers to no more than 5 words for each entry.
A.	
В.	
C.	
3. What abo	ut the community would you want to see be different so that it will remain an
	ut the community would you want to see be different so that it will remain an lace for future generations? Please limit answers to no more than 5 words for each entry.
attractive p	
Attractive p	



1. What do you like about the area?



Access, Mobility, Infrastructure

 LOCATION and proximity to major roads, convenient

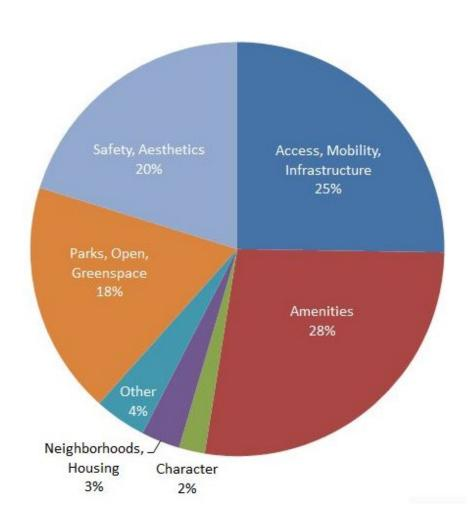
Existing amenities & greenspace

- Toyota Field, Morgan's Wonderland, available shopping
- Green neighborhoods, Kallison Park, remaining open spaces

Neighborhoods, Housing

Schools, lot sizes, neighbors

2. What is missing from the area?



Amenities

 Public and private – restaurants, entertainment destinations, more retail options

Access, Mobility, Infrastructure

 Wurzbach Pkwy/I-35 connection, multimodal transport options

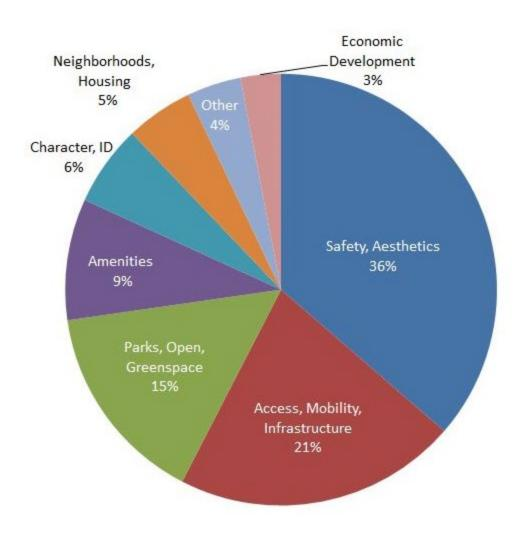
Safety, Aesthetics

More police, code compliance, more green in commercial areas

Character, Identity

Not just a place to pass through

3. What would you like to be different?



Safety, Aesthetics

 Design standards for businesses, clean neighborhoods and vacant lots, patrols

Access, Infrastructure, Mobility

 Multi-modal options and connectivity with bike trails/lanes, sidewalks

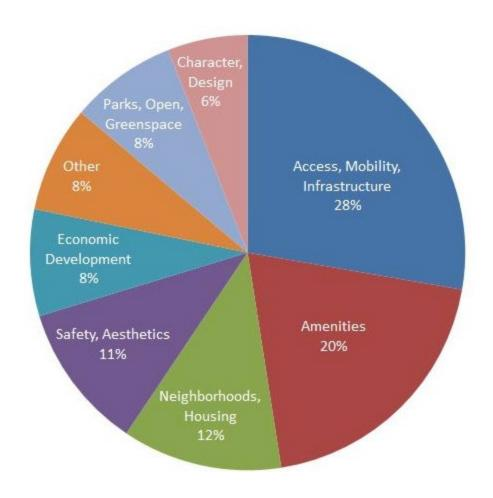
Parks, Open Greenspace

 More green EVERYWHERE, more parks and open spaces

Character

Not crowded, play up defining features

4. What is your "Big Idea" for the area?



Access, Mobility, Infrastructure

• Wurzbach/I-35 interchange, less congestion, manage traffic

Amenities

Mix of uses, destination areas, restaurants, shopping

Neighborhoods, Housing

Options for seniors, living close to work

Economic Development

 Revitalize vacant areas, new development, variety of businesses

Parks, Open, Greenspace

Connected park and trail systems

TOMORROW
discussion: assets, challenges and opportunities

Discussion Questions

- What are the assets of the area we need to protect and leverage?
- What are the challenges in the area?
- What are the opportunities for change/improvements?
- What would you like the NE 410 and I-35 area to be like 20 years from now?



Next Steps

- Keep questionnaire open for more feedback?
- Next Community Meeting: April 11th from 6:00-8:00 PM
- Next Planning Team Meeting(s):
 - Meeting #3: Week of May 6th
 - Meeting #4: Week of June 3rd
- Questions?

Heather Yost, City of San Antonio heather.yost@sanantonio.gov 210.207.7919





NE Loop 410 and 1035 - San Antonio Area Planning Team

Meeting #2

Existing Conditions/Visioning and Goals Thursday, March 21, 2019



Wayland Baptist University Campus Marketing Services

7:45AM — 9:45 AM ambridge Systematics, In Economic & Planning Systems, In Mosaic Planning and Development Service