MEETING SUMMARY:

NE Loop 410 and I-35 Regional Center Community Open House #2

Meeting Date: September 19, 2019

Time: 5:30 – 7:30 PM

Location: NE Service Center, 10303 Tool Yard, SATX 78284

Meeting Objective

The purpose of the Community Open House was for the public to review and provide feedback on topics related to future land use, housing, economic development, and mobility in the NE Loop 410 and I-35 Regional Center Area.

Meeting Format

The meeting was an open-house style format with seven different stations set up around the room. The purpose of each station was to share draft NE Loop 410 and I-35 Regional Center Plan materials with the public and gather their feedback or input. Each station consisted of informational boards and opportunities for the public to record their feedback (either on a board or on paper) on the station topic. The station topics are listed below:

- Station 1: Vision and Goals for the NE Loop 410 and I-35 Regional Center
- Station 2: Draft Future Land Use Map and Recommendations
- Station 3: Housing Strategies
- Station 4: Economic Development Strategies
- Station 5: Mobility Input
- Station 6: TXDOT Representative
- Station 7: Survey Station

A summary and pictures of each station are provided in the pages that follow. Summaries and presentations from NE Loop 410 and I-35 Planning Team Meetings are available on the NE Loop 410 and I-35 Regional Center website: https://nei35.sacompplan.com/documents/

If you have any questions about the NE Loop 410 and I-35 Regional Center Plan, please contact the Project Manager: Heather Yost, City of San Antonio Planning Department.

Email: heather.yost@sanantonio.gov

Phone: (210) 207-7919

PLEASE SCROLL DOWN TO FOLLOWING PAGES FOR DESCRIPTION AND SUMMARY OF EACH STATION



Station 1: Vision and Goals for the NE Loop 410 and I-35 Regional Center

The vision statement describes the desired future state of the NE Loop 410 and I-35 area and the goal statements describe actions and strategies that will help achieve the long-term vision. Vision and goal statements were developed with input received from previous public meetings and surveys (February 21, 2019 and April 11, 2019) as well as Planning Team meetings.

Vision and Goal Statements for the NE Loop 410 and I-35 Regional Center Plan

Vision, Goals, and Strategies

A vision statement describes the desired state of a place in the future. It can be thought of as a community's long-term, "big picture" intention. With community support, an effective vision can influence decisions and inspire action to move toward that idealized future. Goals describe general intentions and outcomes that support the realization of the community's vision. Goals are achieved with recommendations and strategies – these are specific, more narrowly-focused intentions and actions that result in tangible outcomes. Recommendations and strategies will involve specific proposed projects, programs, policies, and other means of achieving the community's vision.

Vision Statement

"The NE Loop 410 and I-35 Regional Center is a place where neighborhoods and businesses thrive and whose unique recreational, educational, and institutional assets draw residents and visitors alike. Its well-connected transportation networks integrate options for automobile, public transit, bicycle, and pedestrian travel allowing efficient access to everything the area has to offer – from entertainment, to parks and hike/bike trails, to businesses that meet day-to-day needs. The Regional Center supports its traditional industrial base, embraces economic development that fosters a balanced mix of live, work, and play options, and evolves in a way that sustains and protects its natural systems and environment."

Goal Statements

Goal 1: Encourage economic development and business diversity that nurture positive community identity.

- Continue to capitalize on existing economic development tools such as the area's Tax Increment Reinvestment Zone, Opportunity Zones, and commercial property improvement grant to incentivize catalytic, community-serving development and reinvestment.
- · Validate and continue implement the land use suggestions in the Northeast Corridor Revitalization Plan.
- . Seek innovative approaches to adaptive reuse of vacant and outdated spaces both large and small.
- . Encourage mixed-use development that attracts businesses that meet the daily needs of the community, such as dining and shopping.
- . Promote redevelopment of the Longhorn Quarry as a regional mixed-use anchor and entertainment destination.
- · Promote and expand upon existing area assets and unique attractions to encourage positive change and Regional Center identity.
- . Support a mix of workforce housing options.

Goal 2: Create a connected transportation network that integrates multiple modes of transportation - including automobile, public transit, bicycle, and pedestrian - to efficiently serve the needs of multiple audiences including area residents, workforce commuters, commerce and

- . Support transportation options and improvements to keep pace with growth and development.
- Improve and install infrastructure that provides options for pedestrians, bicyclists and public transit riders that provides safe and efficient
 connectivity to other major employment hubs as well as the rest of the city.
- , Examine ways to create hike/bike trails within the Regional Center and how to connect them to other trails and parks in the City.
- Explore transportation demand management (TDM) approaches to managing traffic.

Goal 3: Expand and connect greenspace, parks, and trails.

- Examine ways to preserve existing greenspace, reintroduce greenspace into already developed areas, and incorporate natural features into new development.
- . Invest in projects that better connect area neighborhoods and amenities to the regional greenway system and other parks and trails.

Goal 4: Promote community well-being and safety.

- Preserve existing single-family neighborhoods by directing growth to major corridors, with appropriate transitions between high and low-density areas.
- Direct growth and development along major arterials, near intersections, and close to public transit.
- Develop design standards and guidelines for major corridors and redevelopment areas to improve safety, comfort and attractiveness and to foster a recognizable community identity.
- . Encourage a sense of community and pride of place where businesses and residents respect each other and their shared spaces.

Goal 5: Support sustainable development practices that encourage stewardship of the natural environment, create healthy neighborhoods, and minimize the risk of flooding.

. Encourage Low Impact Development (LID) and green infrastructure.

Draft recommendations for Future Land Use, Housing, and Economic Development are provided tonight for your feedback. Please visit each station and let us know if the draft recommendations align with the big-picture Vision and Goals for the NE Loop 410 and I-35 Regional Center.

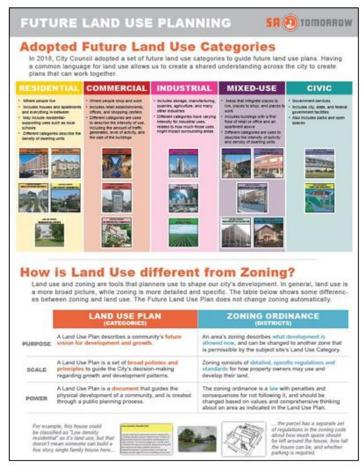


Station 2: Draft Future Land Use Map and Land Use Recommendations

This station provided background information how land use and zoning are used to shape the places where we live, work, shop, and play. The draft future land use map and land use recommendations for the NE Loop 410 and I-35 area were displayed for public feedback. Participants were asked to rate how strongly they agreed/disagreed with each land use recommendation.

Background Information on Land Use and Zoning Boards

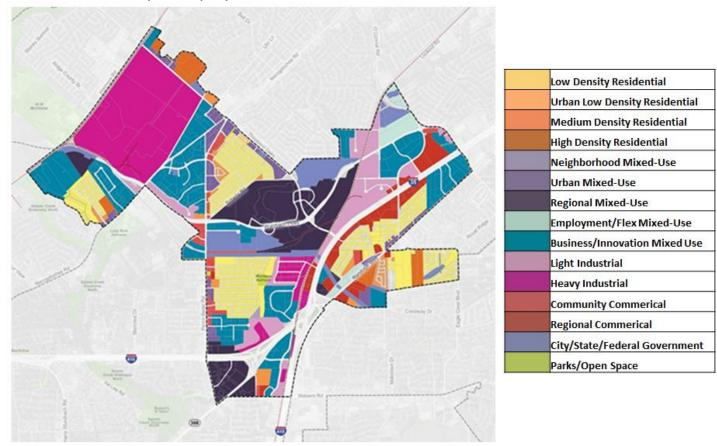






Station 2 (continued)...

Draft Future Land Use Map and Map Key






Station 2 (continued)...

Future Land Use Recommendations and Feedback Boards


Participants were asked to place dot stickers to indicate the extent to which they agree or disagree with each of the five land use recommendations. ("Strongly Agree" is on the left and "Strongly Disagree" is on the right of each board)

Future Land Use Recommendations Boards

- 1. Support mixed-use redevelopment of a variety of scales in identified focus areas and along transit corridors
- Protect the character of established neighborhoods by locating higher-intensity land uses at major intersections, along transit corridors, and near established industrial areas. Strategically transition land use intensities to be compatible with adjacent neighborhoods
- 3. Promote transit-oriented land use (TSLU) near existing and planned transit station areas and key transit corridors.
- Preserve the long-standing employment base of the Regional Center with land use designations that support existing industrial uses, while also providing opportunities to new and emerging industries.
- Encourage Low-Impact Development (LID) and the use of floodplain land for parks, greenbelts, and open spaces where appropriate.





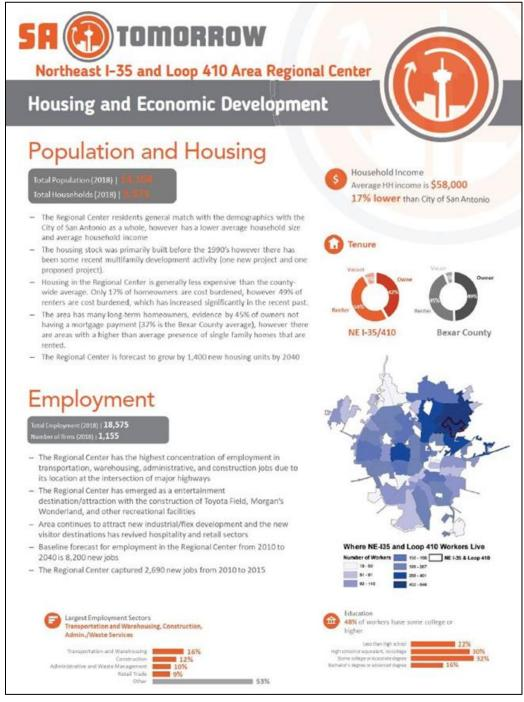




Station 3: Housing Recommendations

This station provided background information on population, housing, and employment in the NE Loop 410 and I-35 Regional Center area. Four draft housing recommendations were displayed for public feedback. Participants were asked to rate how strongly they agreed/disagreed with each recommendation.

Information Board on Housing and Economic Development for Stations 3 and 4






Station 3 (continued)...


Draft Housing Strategies Boards

Participants were asked to place dot stickers to indicate the extent to which they agree or disagree with each of the draft recommendations. ("Strongly Agree" is on the left and "Strongly Disagree" is on the right of each board)

Draft Housing Recommendations:

- 1. Attract and concentrate higherdensity housing in mixed-use areas and transit corridors.
- Support reinvestment in and maintenance of existing housing stock.
- Attract the diversity of housing types needed to meet the demands of the Regional Center workforce and population of all stages of life and income levels.
- 4. Orient new housing to take advantage of area parks, greenways, and open spaces.








Station 4: Economic Development Recommendations

This station provided background information on population, housing, and employment in the NE Loop 410 and I-35 Regional Center area. Four draft economic Development recommendations were displayed for public feedback. Participants were asked to rate how strongly they agreed/disagreed with each recommendation.

Draft Economic Development Recommendations:

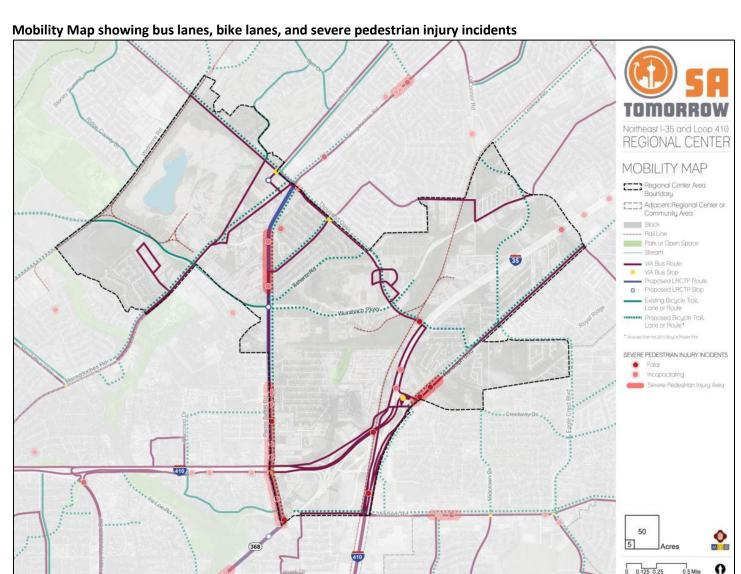
- Leverage and support the Regional Center's existing assets and anchors to create places where people can live, work, shop, dine, and play.
- Encourage reinvestment in and redevelopment of aging shopping centers as mixed-use areas in order to attract a wider variety of locally-serving retail and service businesses.
- Facilitate reinvestment and increased employment activity in existing industrial areas by attracting small-scale manufacturing, local distribution, and showrooming/design services.
- Proactively develop strategies to address access and visibility concerns for businesses within the Regional Center that might be impacted by I-35





Station 5: Mobility Input


The first board in this station was a Mobility Map of the NE Loop 410 and I-35 area showing the location bus lanes, bike lanes, and severe pedestrian injury incidents. The second board invited participants to indicate how easy or difficult it is for them to walk, bike, take the bus, or drive in their communities ("Very Easy" is on the left of the board, "Very Difficult is on the right). The third board invited participants to indicate the modes of transportation they have used within the past month. The choices were walking, biking or dockless scooters, taking the bus, driving, or "other."



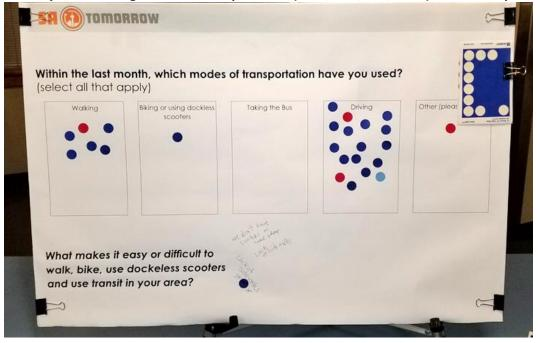


Station 5 (continued)...

Mobility board asking how easy or difficult it is to walk, bike, take the bus, or drive in the community



Mobility board asking modes of transportation (walk, bike, bus, drive) used in the past month





Station 6: TXDOT Representative

Two of the main transportation concerns identified by the NE Loop 410 and I-35 Regional Center area involve the Texas Department of Transportation (TXDOT) expansion and double-decking of I-35 and a potential connector for I-35 and the Wurzbach Parkway. Daniel Worden, TXDOT Transportation Engineer, hosted this station to provide the public with information regarding TXDOT projects in the area. While an I-35/Wurzbach Parkway connector is not anticipated in the near future, information on the expansion of I-35 can be found at: On the TXDOT webpage at: https://www.txdot.gov/inside-txdot/division/debt/strategic-projects/alternative-delivery/i35-nex.html

Station 7: Survey Station

At this station, participants were asked to provide feedback on the information presented at the open house via an online or hard-copy questionnaire. The questionnaire is available in English and Spanish at: https://www.surveymonkey.com/r/NE410I35

There were also large pieces of paper set up throughout the room for participants to record additional thoughts or comments. Pictures of these are below:

